Economic and Social Council

25 June 2014

Committee of Experts on Global Geospatial Information Management

Fourth session

New York, 6-8 August 2014 Item 11 of the provisional agenda*

Development of a knowledge base for geospatial information management

Development of a knowledge base for geospatial Information management

Note by the Secretariat

Summary

The present paper contains the report of the Secretariat on the initiative to design and develop a knowledge base for geospatial information and to disseminate it through a web-based portal for consideration by the Committee of Experts on Global Geospatial Information Management.

At its third session, held in July 2013, the Committee of Experts, by decision 3/112 (see E/2013/46), took note of the report of the Secretariat on the initiative to design and develop a knowledge base for geospatial information and to disseminate it through a web-based portal. The Committee invited Member States to provide feedback to the Secretariat on the structure of the knowledge base portal prototype, and requested the Secretariat to make the beta version of the portal operational after its third session. The report of the Secretariat describes the new structure of the knowledge base and its content in terms of geospatial information themes presented by geographical level (global, regional and national), based on the comments received from Member States. The information, collected from the best practices, case studies and four survey-based studies compiled by countries, will be made available through the knowledge base. The report outlines the actions to be taken for the completion of a searchable and continuously updated repository, building on the existing resources of the website of the Committee of Experts on Global Geospatial Information Management.

* E/C.20/2014/1

_

I. Introduction

- 1. At its third session, held in July 2013, the Committee of Experts took note of the report prepared by the Secretariat on the initiative to design and develop a UN-GGIM knowledge base and disseminate it through a web-based portal, following-up on its previous decision 2/105 to create a knowledge base for geospatial information (E/2012/46,) which was initially mandated by the ECOSOC 2011 resolution that established the Committee of Experts. The Committee invited the Member States to provide feedback to the Secretariat on the structure of the UN-GGIM knowledge base portal prototype, and requested the Secretariat to make the beta version of the UN-GGIM knowledge base portal operational after the Committee of Experts meeting.
- 2. The Secretariat has since sought comments from Member States and international organizations on ways to enhance the structure, content and portal interface of the knowledge base. The Secretariat received very useful comments from a Member State and concrete help on the design and development of the knowledge base from an intern from another Member State. With this help, the Secretariat has initiated the redesign of the knowledge base with a new structure. In addition, it reinforced its content in order to reach out to more users, acknowledging that it will take some time and resources in order to have a finalised operational version of the knowledge base.
- 3. The present report describes the new structure of the knowledge base and its content in terms of geospatial information categories presented by geographical level (global, regional and national). Building on the existing resources of the website of the Committee of Experts, the information, collected from the best practices, case studies and four survey-based studies compiled by countries, will be made available through the Knowledge Base. The report outlines the actions to be taken for the completion of a searchable and continuously updated repository, and the intention of a final product by 2015. The Committee of Experts is invited to take note of the report and to express its views on the way forward for the global geospatial information community, under the coordination of the Committee of Experts, with regard to the development and maintenance of the GGIM knowledge base for geospatial information. Points for discussion and decision are provided in paragraph 16.

II. Structure and content of the knowledge base

- 4. Taking into account comments provided by Member States, following the presentation of the knowledge base prototype at the third session of the Committee of Experts, the Secretariat has proceeded with a new structure for the knowledge base to provide easy access to a global repository of information and knowledge in support of global geospatial information management. The knowledge base is intended to be a dynamic resource that provides a simple user interface and tools to search, browse, find and answer questions on geospatial information management. Its target is a wide cross section of users from the national geospatial information authorities and other governmental organizations, international and regional organizations, universities and research institutions, NGOs and the general public.
- 5. The knowledge base is also intended to be used to generate new information; contribute to the value proposition and understanding of geospatial information; promote the development of geospatial information infrastructures at national, regional and global levels; increase partnerships and collaborative geospatial ventures; and compile and disseminate best practices, particularly those related to legal instruments, management

models and technical standards, in support of capacity development in geospatial information, particularly in developing countries.

- 6. The structure of the knowledge base has been built around three levels of geospatial information management: global, regional and national. Each level is in turn broken down into categories, then eventually into sub-categories (see Annex I). This telescopic structure is built to be simple and intuitive, but also taking into account the functionalities of the software at disposal.
- 7. The home page provides a statement describing the intent of the knowledge base, with simplified access through the three main geospatial information entries presented by geographical level. In addition, the home page provides a list of the latest articles by title, date of posting, as well as date of last modification. We find also the popular articles listed by title, date of posting and rating. Tags of key words related to geospatial information and a search entry are also provided (see Annex II).
- 8. Each of the main entry levels can be opened into a number of categories with a brief explanation on each page associated with the category. The categories under the global level are in turn decomposed into sub-categories. Under each category or sub-category, the knowledge base contains a classified and categorised set of documents covering areas such as: UN-GGIM resolutions, laws/directives related to geospatial information, geospatial information strategies and policies, geospatial information management best practices and case studies in countries, training manuals and technical toolkits on geospatial information, country reports on the progress of national geospatial information infrastructures, information on educational/training institutions in geospatial information, and country survey results among others (see Annex III).
- 9. Key content for the knowledge base is the country survey results on four major thematic areas: (1) the status of national geospatial information management and systems; (2) global geodetic information management; (3) the status of mapping in the world; and (4) the integration of geospatial and statistical information (see Annex IV). The survey-based questionnaires provide a wealth of information which, if organized by country, with a cross-cutting analysis of the results, would help to build a country profile, and eventually to measure progress/changes over time in survey responses.

III. Use and search capabilities

- 10. As stated earlier, it is advantageous to have the information contained in the knowledge base organized by country to measure progress/changes over time in the status of geospatial information. However, those who may be looking for other information may not search for information by country. One suggestion by a Member State is to organize documents, cited in survey responses, by generally agreed SDI components (governance, operational policies, standards, technology, and data). This would better serve those looking for information with a country tag as well so you can always refer back to the country.
- 11. While this is an important step towards a better understanding and overview of the components of a national geospatial information infrastructure and their status in different countries, what is still more important is to identify the gaps experienced by countries, and help find the best ways to work with them and the relevant organizations on how to overcome and close these gaps. Therefore, and it was stated in a previous

report, further work should be carried out in the form of a detailed analysis of the four questionnaires to identify the gaps and devise a road map for supporting Member States in need to strengthen their geospatial information capacities.

- 12. A fundamental component of creating and maintaining the UN-GGIM knowledge base is its population with relevant geospatial information facts to support the work of Member States and other relevant stakeholders. An important body of information needed for the knowledge base is the general information on the status of geospatial information management across Member States. It is therefore proposed that a UN-GGIM Fact Book detailing Member State geospatial information management profiles be created. Such a profile would provide information on the organisation, data and standards, technical infrastructure and current programmes and projects. Annex V details the initial categories and data fields that are proposed for the Member States profile.
- 13. In presenting the prototype, it was suggested to add registration and password-protected logins, but the reaction has been that the knowledge base should be publically accessible in order to maximize the sharing of information. Additionally, the Secretariat has received many requests about the provision of census results by individual countries. In this regard, the Committee of Experts is invited to take a position whether it would be acceptable to respond to the requests and release the results about individual countries.
- 14. The knowledge base is nearing the status of a final product. Capturing all the features outlined initially has been time-consuming and required resources which were not always available. The work on the knowledge base will continue after the beta version has been reviewed by the Member States and after taking into account the views expressed by the Committee of Experts at its fourth session. It is envisaged that the final product would be completed and presented to the Committee of Experts at its fifth session in 2015.
- 15. Importantly, the knowledge base is created upon requests from the Member States and dedicated primarily to their user needs. Its sustainability relies on the degree of involvement of and input from the Member States. Therefore, the Secretariat requests contribution of material from the Member States and a continued provision of updated documents on the status of development of their geospatial information infrastructures. The contribution of the regional committees is also important to populate the knowledge base with useful and productive information on the progress made at regional levels.

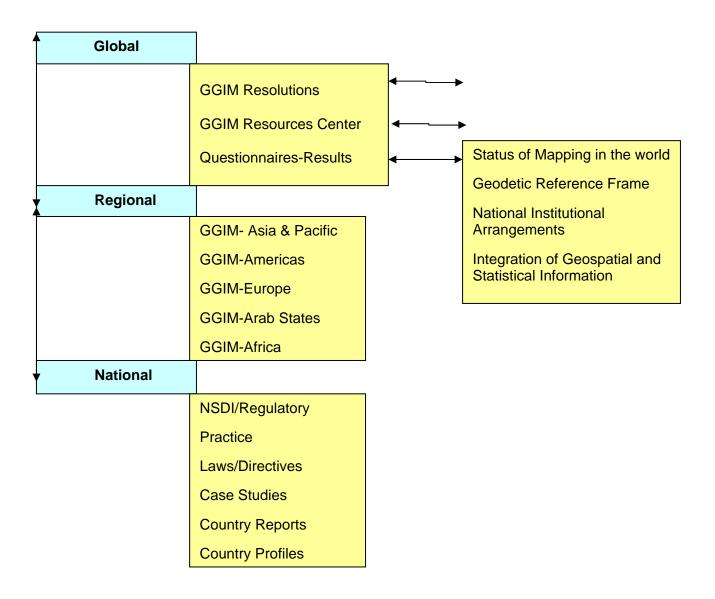
V. Points for discussion

16. The Committee is invited to:

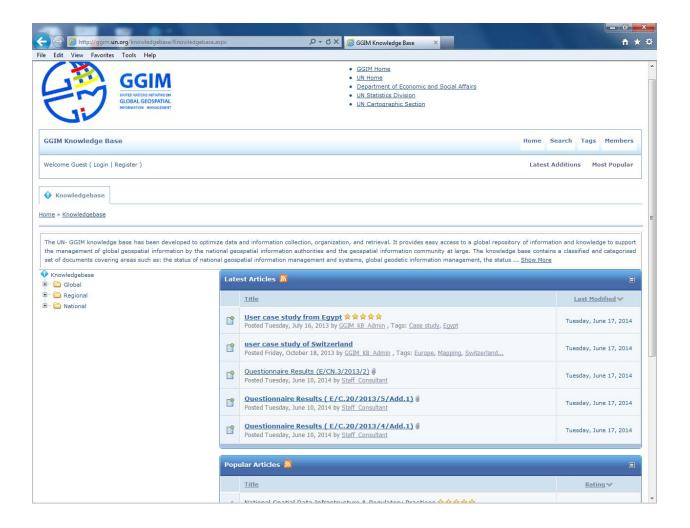
- (a) Take note of the report and to express its views on the way forward for completing the knowledge base portal, including the additional functionalities to be incorporated;
- (b) Encourage Member States to contribute material and assist in the provision of relevant information at national level;
- (c) Consider the proposal to create a UN-GGIM fact book consisting of Member States profiles and to review the categories and data fields required, as well as to contribute to the creation of their member profiles, and whether the profiles should be made public information;
- (d) Provide guidance on what mechanisms will be put in place for the maintenance of the knowledge base, and what other kinds of data/information the geospatial information community wish to have access to; and

(e) Provide guidance on the time frame within which a progress report should be submitted at a future meeting.

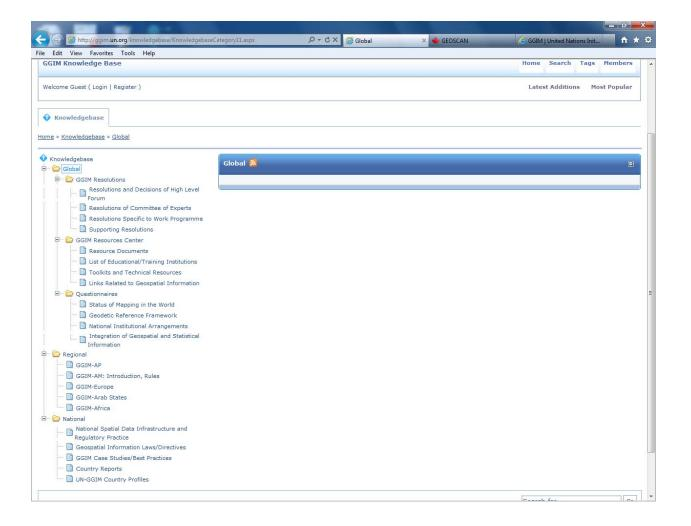
Annex I: Structure of the Knowledge Base



Annex II: Knowledge Base Home Page



Annex III: Categories and Themes



Annex IV: Thematic Questionnaires



Annex V: UN-GGIM Fact Book on Member Profile

1. GENERAL

Country Name

Region Americas/Caribbean
UN-GGIM Regional Body UN-GGIM Americas
Action

Participation Active

Mapping/GGIM Organization

Address

Fax

Contact Name Position E-mail Telephone

2. ORGANISATIONAL FEATURES

GIM Program (*) GIM Policy GIM Legislation GIM Strategy/Plan GIM Web address

Leadership Staff Specific GIM Budget Government Entities Private Sector

3. DATA AND STANDARDS

Fundamental Data Availability Data Sets

Standards Web/Portal Services Data Access Policies

4. TECHNICAL INFRASTRUCTURE

Geodetic Infrastructure ICT Infrastructure Hardware Platform GIM Software Platform

5. CURRENT PROGRAMME AND PROJECTS

Project x
Organization
Project Objectives
Funding
Duration
Achievements

6. ACHIEVEMENTS AND NEEDS

Notable Achievements GIM Requirements Future Areas of Work

(*) GIM: Geospatial Information Management